

# These documents have been scanned!

Do not place un-scanned documents beneath this notice!

Do not remove this notice from this file!

GPO Jacket No. 560-102 Print Order 61540 Rise Business Services, LLC Job=AZ15 5/10/2019

Box Number= AZ15033

Claim Begin-End: AMC428904-AMC428904

1 Initial Receipt



AZ15033-20 AMC428474-AMC428905

AMC#	DATE CLOSED	REMARKS
428904		
•		
·		· · · · · · · · · · · · · · · · · · ·
		· · · · · · · · · · · · · · · · · · ·
		1

### NO WARRANTY IS MADE BY BLM FOR USE OF THE DATA FOR PURPOSES NOT INTENDED BY BLM

United States Department of the Interior Bureau of Land Management LANDS/RECREATION & PLANNING	Receipt
ONE N CENTRAL AVE PHOENIX, AZ 85004 -2203 Phone: 602-417-9200	3121735
Transaction #: 3213591 Date of Transaction: 09/03/2014	

CUSTOMER:

DEAN G BUSH 635 GLASGOW ST HENDERSON,NV 89015-4625 US

LINE #	QTY	DESCRIPTION	REMARKS	UNIT PRICE	TOTAL
1	1.00	LOCATABLE MINERALS / MINING CLAIMS-NOT NEW-UNADJUD,ONE AUTH NO. ONLY / MINING CLAIM MONEY RECEIVED CASES: AMC428904/\$155.00	MAINT FEE PYMNT (1) 2015	- n/a -	155.00
2	1.00	LOCATABLE MINERALS / MINING CLAIMS-NOT NEW-UNADJUD,ONE AUTH NO. ONLY / MINING CLAIM MONEY RECEIVED CASES: AMC428904/\$6.00	NEW LODE LOCATION NOTICE ADD'L FEES	- n/a -	6.00
	TOTAL: \$161.00				

	PAYMENT INFORMATION					
1	AMOUNT:	161.00	POSTMARKED:	08/28/2014		
	TYPE:	CHECK	RECEIVED:	09/02/2014		
	CHECK NO:	913				
		BUSH, DEAN G 635 GLASGOW ST HENDERSON NV 89015-4625 US				

### REMARKS

This receipt was generated by the automated BLM Collections and Billing System and is a paper representation of a portion of the official electronic record contained therein.

# 2 RECEPTS

### United States Department of the Interior Bureau of Land Management LANDS/RECREATION & PLANNING ONE N CENTRAL AVE PHOENIX, AZ 85004 -2203

Phone: 602-417-9200

**Transaction #:** 3190891 **Date of Transaction:** 08/12/2014

CUSTOMER:

DEAN G BUSH 635 GLASGOW ST HENDERSON,NV 89015-4625 US

LINE #	QTY	DESCRIPTION	REMARKS	UNIT PRICE	TOTAL
1		AUTH NO. ONLY / MINING CLAIM	PENDING REVIEW BY ADJ FOR NEW LODE LOCATION NOTICE	- n/a -	188.00
	TOTAL: \$188				

	PAYMENT INFORMATION					
1	AMOUNT:	188.00	POSTMARKED:	08/08/2014		
	TYPE:	CHECK	RECEIVED:	08/11/2014		
	CHECK NO:	909		·····		
		BUSH, DEAN G 635 GLASGOW ST HENDERSON NV 89015-4625 US	1			

### REMARKS

This receipt was generated by the automated BLM Collections and Billing System and is a paper representation of a portion of the official electronic record contained therein.

No:

3099361

Receipt

# NOTICE!!

# These documents have been scanned!

# Do not place un-scanned documents beneath this notice!

# Do not remove this notice from this file!

GPO Jacket No. 560-102 Print Order 61540 Rise Business Services, LLC Job=AZ15 5/10/2019

Box Number= AZ15033

# 

Claim Begin-End: AMC428904-AMC428904

2 Correspondence



AZ15033-20 AMC428474-AMC428905

# NO DOCUMENTS FOUND

NO DOCUMENTS FOUND NO DOCUMENTS FOUND



# These documents have been scanned!

# Do not place un-scanned documents beneath this notice!

# Do not remove this notice from this file!

GPO Jacket No. 560-102 Print Order 61540 Rise Business Services, LLC Job=AZ15 5/10/2019

Box Number= AZ15033

Claim Begin-End: AMC428904-AMC428904

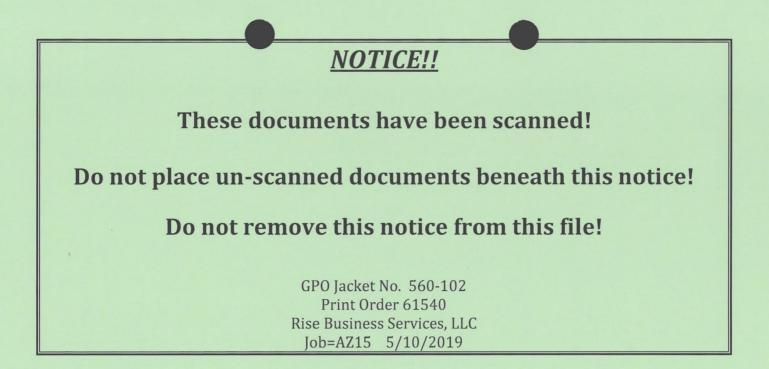
**3** Transfers



AZ15033-20 AMC428474-AMC428905

# NO DOCUMENTS FOUND

NO DOCUMENTS FOUND NO DOCUMENTS FOUND



Box Number= AZ15033

Claim Begin-End: AMC428904-AMC428904

4 Annual Filings



AZ15033-20 AMC428474-AMC428905

Form 3830-5 (June 2014)

### UNITED STATES DEPARTMENT OF THE INTERIOR BUREAU OF LAND MANAGEMENT MAINTENANCE FEE PAYMENT FORM FOR LODE CLAIMS, MILL SITES, AND TUNNEL SITES

Remitter Name: Deon L. Bush	
Mailing Address: 635 Alasgow-Sti	
City, State, Zip: Henderson nevada 89015	-

Check here if this is a change of address.

### FOR COUNTY RECORDER'S USE

No. of claims/sites\_\_\_\_\_\_ x \$1**6**5 per claim/site Total due BLM S\_\_\_\_\_\_65.00

- The maintenance fee may be paid by cash, check, money order. Bureau of Land Management (BLM) Declining Deposit Account, or credit card (VISA, American Express, Discover, or MasterCard). Payments must be remitted to the BLM State Office where your claim or site is recorded and received on or before September 1. If the payment is mailed, the envelope must be postmarked by a bona fide delivery service on or before September 1 and received at the proper BLM State Office within 15 calendar days after the due date. Payments may also be made by telephone using a credit card. A complete listing of BLM State Offices with their addresses and phone numbers can be found at http://www.blm.gov.
- 2. The maintenance fee for the following claim(s)/site(s) applies to the assessment year 202l

CLAIM/SITE NAME	BLM SERIAL NO.
Trailside Gold	AMC 428904
	PHOENI
AMOUNT 105 AUG 2 6 2020 RECEIPT NO: INIT. *** BLM-ASO**	CH AZ STATE OFFICE

### United States Department of the Interior Bureau of Land Management DIV OF LANDS, MINRLS & ENERGY ONE N CENTRAL AVE PHOENIX, AZ 85004 -4427 Phone: 602-417-9200

Receipt

No:

4783975

Transaction #: 4910989 Date of Transaction: 08/18/2020

CUSTOMER:

DEAN G BUSH 635 GLASGOW ST HENDERSON,NV 89015-4625 US

LINE #	QTY	DESCRIPTION	REMARKS	UNIT PRICE	TOTAL
1	1.00	LOCATABLE MINERALS / MINING CLAIMS-NOT NEW-UNADJUD,ONE AUTH NO. ONLY / MINING CLAIM MONEY RECEIVED CASES: AMC428904/\$165.00	2021 MAINTENANCE/1	- n/a -	165.00
TOTAL:			:	\$165.00	

PAYMENT INFORMATION					
1	AMOUNT:	165.00 POSTMARKED: N/A		N/A	
	TYPE:	CHECK	RECEIVED:	08/18/2020	
	CHECK NO:	: 1208			
		BUSH, DEAN G 635 GLASGOW ST HENDERSON NV 89015-4625 US			

# REMARKS

This receipt was generated by the automated BLM Collections and Billing System and is a paper representation of a portion of the official electronic record contained therein.

Dean I, Bush 635 Ilasgow St. Henderson, Nevada 89015

8500434427 0041

LAS VEGAS NV 890 12 AUG 2020 PM 4 L

Dept. of the Interior Bureau of Land ma nagement arizono State office 1 north central avenue, Suite 800 Phoenix, arizona 85004-4427 նրդ Մեզիուզի ՄՄՄԵզգ (ՄՄՄիզիզի ել իսկ ՄՄՄՄիզիզի ՄՄՄ

42890

Form 3830-5 (June 2014)

### UNITED STATES DEPARTMENT OF THE INTERIOR BUREAU OF LAND MANAGEMENT MAINTENANCE FEE PAYMENT FORM FOR LODE CLAIMS, MILL SITES, AND TUNNEL SITES

Remitter Name: Dean H. Bush Mailing Address: 635 Glasgow st; City, State, Zip: Henderson, Nevada 89015

\_\_\_ Check here if this is a change of address.

### FOR COUNTY RECORDER'S USE

No. of claims/sites x \$155 per claim/site Total due BLM \$\_\_\_\_\_65.00

- 1. The maintenance fee may be paid by cash, check, money order, Bureau of Land Management (BLM) Declining Deposit Account, or credit card (VISA, American Express, Discover, or MasterCard). Payments must be remitted to the BLM State Office where your claim or site is recorded and received on or before September 1. If the payment is mailed, the envelope must be postmarked by a bona fide delivery service on or before September 1 and received at the proper BLM State Office within 15 calendar days after the due date. Payments may also be made by telephone using a credit card. A complete listing of BLM State Offices with their addresses and phone numbers can be found at http://www.blm.gov.
- 2. The maintenance fee for the following claim(s)/site(s) applies to the assessment year 2020

CLAIM/SITE NAME	BLM SERIAL NO. AMC 428904		
Trailside Gold			
	PHO BLM		
	PHOENIX. ARIZONA		
	X. ARI		
	RIZONA		
PNTEREN	- ANIIC		
AUG 2 0 ZUIS	#453219		

United States Department of the Interior Bureau of Land Management DIV OF LANDS, MINRLS & ENERGY	Receipt		
ONE N CENTRAL AVE PHOENIX, AZ 85004 -4427 Phone: 602-417-9200	No:	4532145	
Transaction #: 4653013 Date of Transaction: 08/14/2019			
CUSTOMER:	A MARTINE AND		
DEAN G BUSH 635 GLASGOW ST HENDERSON,NV 89015-4625 US			

LINE #	QTY	DESCRIPTION	REMARKS	UNIT PRICE	TOTAL
1	1.00	· · · · · · · · · · · · · · · · · · ·	MAINT 20201/	- n/a -	165.00
	1		ΤΟΤΑ	AL:	\$165.00

		PAYMENT INFORMATION	
1	AMOUNT:	165.00	POSTMARKED: N/A
	TYPE:	CHECK	RECEIVED: 08/13/2019
	CHECK NO:	: 1158	
		BUSH, DEAN G 635 GLASGOW ST HENDERSON NV 89015-4625 US	

### REMARKS

This receipt was generated by the automated BLM Collections and Billing System and is a paper representation of a portion of the official electronic record contained therein.

Form 3830-5 (June 2014)

### UNITED STATES DEPARTMENT OF THE INTERIOR BUREAU OF LAND MANAGEMENT MAINTENANCE FEE PAYMENT FORM FOR LODE CLAIMS, MILL SITES, AND TUNNEL SITES

Remitter Name: Dean G. Bush
Mailing Address: 635 Glasgow St.
City, State, Zip: <u>Henderson, Nevada 89015</u>

Check here if this is a change of address.

### FOR COUNTY RECORDER'S USE

No. of claims/sites\_\_\_\_\_\_ x \$155 per claim/site\_\_\_\_\_ Total due BLM \$\_\_\_\_\_55.00

42890"

- 1. The maintenance fee may be paid by cash, check, money order. Bureau of Land Management (BLM) Declining Deposit Account, or credit card (VISA, American Express, Discover, or MasterCard). Payments must be remitted to the BLM State Office where your claim or site is recorded and received on or before September 1. If the payment is mailed, the envelope must be postmarked by a bona fide delivery service on or before September 1 and received at the proper BLM State Office within 15 calendar days after the due date. Payments may also be made by telephone using a credit card. A complete listing of BLM State Offices with their addresses and phone numbers can be found at http://www.blm.gov.
- 2. The maintenance fee for the following claim(s)/site(s) applies to the assessment year 2019.

CLAIM/SITE NAME	BLM SERIAL NO.
Trailside Gold	AMC 428 904
	PHOEN
	PHOENIX, ARIZONA
	X. AF
	ONA PERE
1/ 11/21 VQ	AUG 2 1 2018
# 4236169	BY: RAM

Dean H. Bush 635 Glasgow st. Henderson, nevada 89015

D: 00

٩

2018 AUG 1 LI

PHOENIX. ARIZONA

RECEIVED BLM AZ STATE OFFICE LAS VEGAS MV 890



CB ALKS 2018 FM 4 L

United States Dept: of the Interior Bureau of Land Management Div. of Lands, minerals + Ener

one N Central ave. Suite 800

Phoenix, arizona 85004

85004-442700

### United States Department of the Interior Bureau of Land Management DIV OF LANDS, MINRLS & ENERGY ONE N CENTRAL AVE PHOENIX, AZ 85004 -4427 Phone: 602-417-9200

Receipt

No:

3932519

Transaction #: 4042096 Date of Transaction: 08/11/2017

### CUSTOMER:

DEAN G BUSH 635 GLASGOW ST HENDERSON,NV 89015-4625 US

LINE #	QTY	DESCRIPTION	REMARKS	UNIT PRICE	TOTAL
1		LOCATABLE MINERALS / MINING CLAIMS- NOT NEW-UNADJUD,ONE AUTH NO. ONLY / MINING CLAIM MONEY RECEIVED CASES: AMC428904/\$155.00	MAINT 2018/1	- n/a -	155.00
			TOT	AL:	\$155.00

PAYMENT INFORMATION					
1	AMOUNT:	155.00 POSTMARKED: 08/07/2017			
	TYPE:	CHECK	RECEIVED:	08/10/2017	
	CHECK NO:	1046			
		BUSH, DEAN G 635 GLASGOW ST HENDERSON NV 89015-4625 US			

### REMARKS

This receipt was generated by the automated BLM Collections and Billing System and is a paper representation of a portion of the official electronic record contained therein.

T

United States Department of the Interior Bureau of Land Management		Receipt
DIV OF LANDS, MINRLS & ENERGY ONE N CENTRAL AVE PHOENIX, AZ 85004 -4427 Phone: 602-417-9200	No:	4236169
Fransaction #: 4351539Date of Transaction: 08/15/2018CUSTOMER:		
DEAN G BUSH		


635 GLASGOW ST HENDERSON,NV 89015-4625 US

LINE	οτν	DESCRIPTION	REMARKS	UNIT PRICE	TOTAL
#	1.00	NOT NEW-UNADJUD, ONE AUTITNO. OND PARTING CLAIM MONEY RECEIVED	MAINT 2019/1	- n/a -	155.00
		CASES: AMC428904/\$155.00	ТОТ	AL:	\$155.00

	PAYMENT INFORMATION					
1	AMOUNT:	155.00	POSTMARKED: N/A RECEIVED: 08/14/2018			
	TYPE: CHECK NO:	CHECK				
	NAME:	BUSH, DEAN G				
		635 GLASGOW ST HENDERSON NV 89015-4625 US				

# REMARKS

This receipt was generated by the automated BLM Collections and Billing System and is a paper representation of a portion of the official electronic record contained therein.



Form 3830-5 (June 2014)

### UNITED STATES DEPARTMENT OF THE INTERIOR BUREAU OF LAND MANAGEMENT MAINTENANCE FEE PAYMENT FORM FOR LODE CLAIMS, MILL SITES, AND TUNNEL SITES

Remitter Name: Dean M. Bush Mailing Address: <u>635 Hlaggow At:</u> City, State, Zip: <u>Henderson, Nevada 89015</u>

Check here if this is a change of address.

FOR COUNTY RECORDER'S USE

No. of claims/sites\_\_\_\_\_\_ x \$155 per claim/sites\_\_\_\_\_\_ Total due BLM \$\_\_\_\_\_\_55.00

1. The maintenance fee may be paid by cash, check, money order. Bureau of Land Management (BLM) Declining Deposit Account, or credit card (VISA, American Express, Discover, or MasterCard). Payments must be remitted to the BLM State Office where your claim or site is recorded and received on or before September 1. If the payment is mailed, the envelope must be postmarked by a bona fide delivery service on or before September 1 and received at the proper BLM State Office within 15 calendar days after the due date. Payments may also be made by telephone using a credit card. A complete listing of BLM State Offices with their addresses and phone numbers can be found at http://www.blm.gov.

2. The maintenance fee for the following claim(s)/site(s) applies to the assessment year  $2\sigma/8$ .

CLAIM/SITE NAME	BLM SERIAL NO.
Trailside Gold	AMC 428 904
	B
	0 P 2:
	<b>58</b>
	PNTER
# 39325,	19 AUG 14 201
	BY - RiAm-

		428904
Form 3830-5 (June 2014)	UNITED STAT DEPARTMENT OF THE BUREAU OF LAND MA MAINTENANCE FEE PAYN LODE CLAIMS, MILL SITES, A	E INTERIOR NAGEMENT <b>NIL AUG 12 P 3 03</b>
Mailing Address: 6	Dean G. Bush 35 Glasgow At Inderson nevada 89015	
Check here if this	is a change of address.	FOR COUNTY RECORDER'S USE
		No. of claims/sites / x \$155 per claim/site Total due BLM \$55.00

- 1. The maintenance fee may be paid by cash, check, money order, Bureau of Land Management (BLM) Declining Deposit Account, or credit card (VISA, American Express, Discover, or MasterCard). Payments must be remitted to the BLM State Office where your claim or site is recorded and received on or before September 1. If the payment is mailed, the envelope must be postmarked by a bona fide delivery service on or before September 1 and received at the proper BLM State Office within 15 calendar days after the due date. Payments may also be made by telephone using a credit card. A complete listing of BLM State Offices with their addresses and phone numbers can be found at http://www.blm.gov.
- 2. The maintenance fee for the following claim(s)/site(s) applies to the assessment year 2017.

CLAIM/SITE NAME	BLM SERIAL NO.
Trailside Gold	AMC 428904
· · · · · · · · · · · · · · · · · · ·	
	ENTERED-
# 3630394	AUG 1 6 2016

Dean H. Bush 635 Glasgow H. Henderson, nevada 89015

145 YEAS NY 589



109 MUIS 2016 PM 2 L

united States Department of the Interior Bureau of Land Mangement arizona state office one north central are. Suite " o phoenix, arizona 85004

ą

### United States Department of the Interior Bureau of Land Management DIV OF LANDS, MINRLS & ENERGY ONE N CENTRAL AVE PHOENIX, AZ 85004 -4427 Phone: 602-417-9200

Receipt

No:

3630394

Transaction #: 3734182 Date of Transaction: 08/15/2016

CUSTOMER:

DEAN G BUSH 635 GLASGOW ST HENDERSON,NV 89015-4625 US

LINE #	QTY	DESCRIPTION	REMARKS	UNIT PRICE	TOTAL
1	1.00	LOCATABLE MINERALS / MINING CLAIMS- NOT NEW-UNADJUD,ONE AUTH NO. ONLY / MINING CLAIM MONEY RECEIVED CASES: AMC428904/\$155.00	MAINT 2017/	- n/a -	155.00
			ΤΟΤ	AL:	\$155.00

	PAYMENT INFORMATION								
1	AMOUNT:	155.00	POSTMARKED:	08/09/2016					
	TYPE:	CHECK	RECEIVED:	08/12/2016					
	CHECK NO:	0993							
		BUSH, DEAN G 635 GLASGOW ST HENDERSON NV 89015-4625 US							

### REMARKS

This receipt was generated by the automated BLM Collections and Billing System and is a paper representation of a portion of the official electronic record contained therein.

UNITED S UNITED S DEPARTMENT OF BUREAU OF LAND MAINTENANCE FEE P LODE CLAIMS, MILL SITE	THE INTERIOR MANAGEMENT PAYMENT FORM FOR
Remitter Name: <u>Dean J. Bush</u> Mailing Address: <u>635 Lladgow At</u> . City, State, Zip: <u>Henderson</u> , Nevada 8901	
Check here if this is a change of address.	FOR COUNTY RECORDER'S USE
	No. of claims/sites/


x \$155 per claim/site Total due BLM \$\_\_\_\_\_5.00

RECEIPT # 3364091

- 1. The maintenance fee may be paid by cash, check, money order, Bureau of Land Management (BLM) Declining Deposit Account, or credit card (VISA, American Express, Discover, or MasterCard). Payments must be remitted to the BLM State Office where your claim or site is recorded and received on or before September 1. If the payment is mailed, the envelope must be postmarked by a bona fide delivery service on or before September 1 and received at the proper BLM State Office within 15 calendar days after the due date. Payments may also be made by telephone using a credit card. A complete listing of BLM State Offices with their addresses and phone numbers can be found at http://www.blm.gov.
- 2. The maintenance fee for the following claim(s)/site(s) applies to the assessment year  $\frac{2016}{16}$ .

CLAIM/SITE NAME	BLM SERIAL NO.			
Trailside Lold	AMC 428904			
	×			
	81.M 2015 PH			
	IX. IC			
	ARIZONA			
	A - CE			

Use a separate sheet for additional claim/site names, serial numbers, and claimant names and addresses.



Dean Y. Bush 635 Glasgow st. Henderson nevada 89015

LAS VEGAS NV 890



07 AUG 2017 PM 2 L

RECEIVED BLM AZ STATE OFFICE

2017 AUG 10 P 2:58

PHOENIX, ARIZONA

United States Dept. of the Interior Bureau of Lond Management ariyona State office I north Central ave. Suite 800 phoenix, ariyona 8500 H

85004-442700

LAS VEGAS HIVERO


OS AUS 2015 PHAL



Dean J. Bush 635 Alagow st. Henderson, Nevada 89015 BLM AZ STATE OFFICE 2015 AUG 10 P 3 03 MIDENIX: ARIZONA

United States Dept. of the Interior Bureau of Land Management arizona State office 1 north central avenue, Suite 800

<u>eennaaaa27</u>



### United States Department of the Interior Bureau of Land Management LANDS/RECREATION & PLANNING ONE N CENTRAL AVE PHOENIX, AZ 85004 -2203 Phone: 602-417-9200

Receipt

No:

3364091

Transaction #: 3462134 Date of Transaction: 08/11/2015

CUSTOMER:

DEAN G BUSH 635 GLASGOW ST HENDERSON,NV 89015-4625 US

LINE #	QTY	DESCRIPTION	REMARKS	UNIT PRICE	TOTAL		
1	1.00	IIONEY/MINING (LAIM MONEY RECEIVED)	MAINT FEE PYMNT (1) 2016	- n/a -	155.00		
	TOTAL: \$155.00						

PAYMENT INFORMATION								
1	AMOUNT:	155.00	POSTMARKED:	08/05/2015				
	TYPE:	CHECK	RECEIVED:	08/10/2015				
CHECK NO: 0953								
NAME: BUSH, DEAN G 635 GLASGOW ST HENDERSON NV 89015-4625 US								

### REMARKS

This receipt was generated by the automated BLM Collections and Billing System and is a paper representation of a portion of the official electronic record contained therein.

### MAINTENANCE FEE PAYMENT

Claimant Name: Dean H. Bush
Address; 635 Alasgow st.
City: Henderson State: NV Zip: 39015
Telephone: 702 - 564 - 7745
E-mail address:
Signature: Deven A. Bush

BLM Date Stamp		

Check here if this is a change of address.

LINE NO.	AMC NUMBER	CLAIM/SITE NAME	COUNTY RECORDER DATA (If available)	TWP	RNG	SEC
1		Trailfide Hold		2.7.N	214	6
2						
3						
4	- -					<del>.</del>
5						
6				م-	<b>N</b>	?
7			4	HOE	ZUN AUG	
8	·····			NIX.	1 91	RECE
9				ARIZON		IVE
10				ZON	0FF1	
addition	al claims on F	orm MCF114.	No. of Claims:		<b>B</b> m	
			Check No:	Init		-
			Desition			

Bureau of Land Management Arizona State Office www.blm.gov/az/

No. of Claims:	x \$140 = 0	
Check No:	Init	
Receipt No.:		
For BLM Use Only		

Form: MCF112 Revised July 2009

This form is available from the Arizona Department of Mines and Mineral Resources and may be reproduced.





### SUPPLEMENTAL ATTACHMENT

May be used with the following forms for listing additional mining claims:

Check One.

- Affidavit of Performance of Annual Work
- Maintenance Fee Payment
- Notice of Intent to Hold Mining Claims
- Notice of Non-Liability for Labor and Materials Furnished

LINE NO.	AMC NUMBER	CLAIM/SITE NAME	COUNTY RECORDER DATA (If available)	TWP	RNG	SEC
						•
			2000			

Form MCF114 Revised June 2005

This form is available from the Arizona Department of Mines & Mineral Resources and may be reproduced.

BLM Date Stamp



# NOTICE!!

# These documents have been scanned!

# Do not place un-scanned documents beneath this notice!

Do not remove this notice from this file!

GPO Jacket No. 560-102 Print Order 61540 Rise Business Services, LLC Job=AZ15 5/10/2019

and a

Box Number= AZ15033

Claim Begin-End: AMC428904-AMC428904

5 Miscellaneous



AZ15033-20 AMC428474-AMC428905

8/28 +++ Enclosed is check for the amount of \$161.00 for claim maintenance fee for coming year '14-15 owed on filing feed of June 20.14 day - Recorded \_\_\_\_\_\_ = 08/12/14 #3190891 \_\_\_\_\_\_ = 08/12/14 and rem Due to increase in filing bees tronsas which I did not know about. 3097261 Receipt 128904 Dean J. Bush AMCH 635 Alasgow st. Henderson, Nevada 89015 PA.# 702-564-7745

NU. OF CLAIMS 161.00 AMOUNT RECEIPT NO. 3 INIT. \* BLM

Login ID4268 Entry Date09/05/2014 Total Amount\$20.00



## **Original Order Items**

Line	Order#	AuthNos	TransDate	Action	Amount	CostCtr	R Org	BPD Year	Fund
1	3190891	AMC428904 -	08/12/2014	MINING CLAIM MONEY RECEIVED	\$188.00	LLAZ931000	LLAZ931000	2014	XXXL65001

### **Order Items To Be Generated for Transfer**

Lin	Order#	AuthNos	TransDate	Action	Amount	CostCtr	R Org	BPD Year	Fun
1	3190891	AMC428904 🔻	9/5/2014	MINING CLAIM MONEY RECEIVED	\$-20.00	LLAZ931000	LLAZ931000	2014	XXXL65
2	3190891	AMC428904 💌	9/5/2014	NEW MINING CLAIM PROCESSING FEE	\$20.00	LLAZ931000	LLAZ931000	2014	14XL11

Login ID4268 Entry Date09/05/2014 Total Amount\$34.00

# **Original Order Items**



Line	Order#	AuthNos	TransDate	Action	Amount	CostCtr	R Org	BPD Year	Fund
1	3190891	AMC428904 -	08/12/2014	MINING CLAIM MONEY RECEIVED	\$188.00	LLAZ931000	LLAZ931000	2014	XXXL65001

### **Order Items To Be Generated for Transfer**

Lin	Order#	AuthNos	TransDate	Action	Amount	CostCtr	R Org	BPD Year	Fι
1	3190891	AMC428904 🔻	9/5/2014	MINING CLAIM MONEY RECEIVED	\$-34.00	LLAZ931000	LLAZ931000	2014	XXXL
2	3190891	AMC428904 💌	9/5/2014	NEW MINING CLAIM LOCATION FEE \$34	\$34.00	LLAZ931000	LLAZ931000	2014	14XL1

Login ID4268 Entry Date09/05/2014 Total Amount\$140.00



## **Original Order Items**

Lir	e Order#	AuthNos	TransDate	Action	Amount	CostCtr	R Org	BPD Year	Fund
1	3190891	AMC428904 💌	08/12/2014	MINING CLAIM MONEY RECEIVED	\$188.00	LLAZ931000	LLAZ931000	2014	XXXL6500]
2	3213591	AMC428904 💌	09/03/2014	MINING CLAIM MONEY RECEIVED	\$6.00	LLAZ931000	LLAZ931000	2014	XXXL65001

### **Order Items To Be Generated for Transfer**

Line	Order#	AuthNos	TransDate	Action	Amount	CostCtr	R Org	BPD Year	Func
1	3190891	AMC428904 -	9/5/2014	MINING CLAIM MONEY RECEIVED	\$-134.00	LLAZ931000	LLAZ931000	2014	XXXL65
2	3190891	AMC428904 -	9/5/2014	NEW MINING CLAIM MAINT FEE \$140	\$134.00	LLAZ931000	LLAZ931000	2014	14XL11(
3	3213591	AMC428904 -	9/5/2014	MINING CLAIM MONEY RECEIVED	\$-6.00	LLAZ931000	LLAZ931000	2014	XXXL65
4	3213591	AMC428904 -	9/5/2014	NEW MINING CLAIM MAINT FEE \$140	\$6.00	LLAZ931000	LLAZ931000	2014	14XL11(

# NOTICE!!

# These documents have been scanned!

# Do not place un-scanned documents beneath this notice!

Do not remove this notice from this file!

GPO Jacket No. 560-102 Print Order 61540 Rise Business Services, LLC Job=AZ15 5/10/2019

Box Number= AZ15033

# 

Claim Begin-End: AMC428904-AMC428904

6 Location Notices-Amendments and Supporting Documents



AZ15033-20 AMC428474-AMC428905

Run Date/Time: 09/10/2014 03:43 PM			VE) Serial R	egister Page	<u>}</u>	Page 1 of
01 05-10-1872;017STAT0091;30USC26,28,34 Case Type 384101: LODE CLAIM Claim Name: TRAILSIDE GOLD Commodity :					Total Acres 20.660	Serial Number AMC428904 Lead File Number AMC428904
Case Disposi Required Mai						
Name & Addre						Int Rel
RICHARDSON T BUSH DEAN G		635 GLASGOW ST 635 GLASGOW ST		HENDERSON, N HENDERSON, N		CLAIMANT CLAIMANT
Mer Twp Rng	Sec	Quadrant	District/Fie	ld Office		County
14 0270N 02	10W 006	SE KING	IAN FO		MOHA	AVE
Act Date	Code	Action	Action Remar	ks		Receipt Number
06/20/2014	403	LOCATION DATE				
08/11/2014	395	RECORDATION NOTICE RECD	1			3099361
09/02/2014	782	MAINTENANCE FEE PAYMENT	2015;\$155			3121735
08/11/2014	484	LOCATION YEAR / MAINTENAN	C 2014;\$140			3099361

501 ACCT ADV IN LEAD FILE AMC428904; 08/11/2014 08/07/2014 404 COUNTY RECORDATION 2014034569;

Line Nr Remarks

FOR USE OF THE DATA FOR PURPOSES NOT INTENDED BY BLM

# DEPARTMENT OF THE INTERIOR BUREAU OF LAND MANAGEMEI MINING CLAIMS (LIVE) Carial Deviator

NO WARRANTY IS MADE BY BLM

MINING	CLAIM	STATUS	<b>REPORT</b>

Data Entered: 09/10/14 RAM	MTP Checked By: 09/10/14 Rufor GEO Checked By: 09/10/14 Rufor
LEAD SERIAL NUMBER: AMC 428904	thru AMC
NUMBER OF CLAIMS & TYPE:	CHARGES: Location Fee @ \$34 = \$
PLACER	Processing Fee @ $$20 = $$
ASSOCIATION PLACER	Maintenance Fee @ \$140 = \$
MILL SITE	Add'l Maint Fee for Assoc Placer = \$
TUNNEL SITE	SUBTOTAL \$
TOTAL ACREAGE: N/A Per Claim	Other Fees \$
	Other Fees \$ TOTAL \$ 188,000
DOCUMENTS RECEIVED VIA : Over-the-Counter [ ] M	ail [ 1] TIMELY FILED: Yes [ 1] No [ ]
T R SE T R SE T R SE	EC
SPLIT ESTATE: N/A [ ] SX [ ] PX [ ] OTHER [ SRHA [ ] Was proper Notice filed if locate	
RECONVEYED MINERALS ON BLM LAND REQUIRE OPENING         Open to Entry On       N/A         COMMENTS/STATUS:       VOID []         PARTIALLY VOID []         OTHER []	
[ ] Claimant acknowledges that portions of the following claim	(s) site(s) may be void or voidable.
Printed Name of Claimant	Signature of Claimant
**************************************	UDICATION***************
	INITIALS

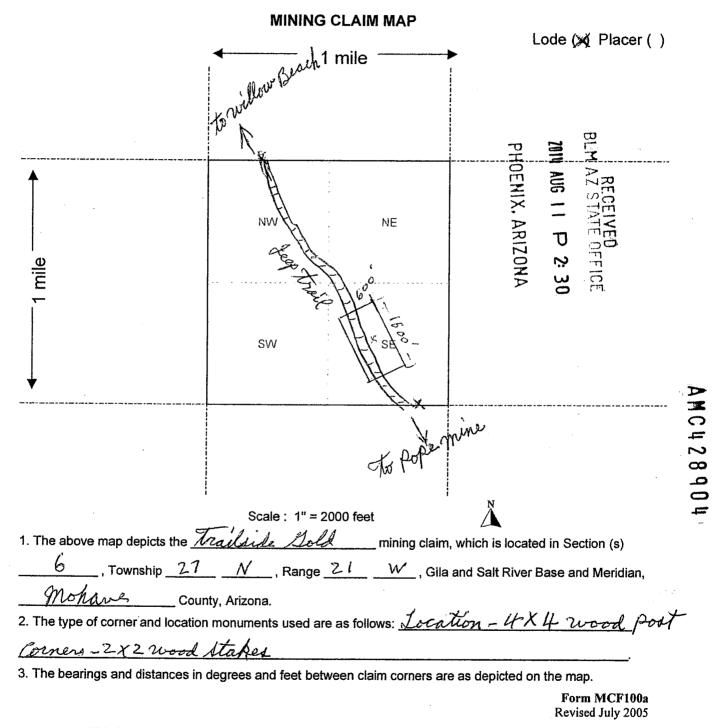
Y.		OFFICIAL RECORD OF MOHAVE COUNT CAROL MEIER, COUNTY RECORDER 08/07/2014 02:1	Y							
		PAGE: 1 of 2								
	LOCATION NOTICE FOR LODE MINING CLAIM NOTICE IS HEREBY GIVEN that the Trailide Hole	L BLM	ZOIN AUG							
ET	by Dean &. Bush and Richardson whose current mailing	g	II FIX. AF							
	address is 635 Glasgow St. Henderson neva	<u>la</u>	DEFICE							
	The general course of this claim is N.W. by S.E. and it is situated in Mohave									
	County, Arizona. This claim is 1500 feet in length and 600 feet in width. This claim runs									
	from the location monument on which this location notice is posted approximately $750$ feet in a									
	<u><math>NW</math></u> direction to the <u><math>N</math></u> end line and <u><math>750</math></u> feet in a <u><math>S.E</math></u> direction to the									
	end line. This claim is marked by six monuments, one at each corner and one at the center of each									
	end line of the claim.									
	The location monument on which this notice is posted is situated within Section <u>6</u> , Township <u>27</u>									
	N, Range 21, W, Gila Salt River Base and Meridian, Arizona and this claim encompasses portions									
	of the following quarter section (s), section (s), Township (s) and Rat $T_1 27N R_2 1W$	nge (s) <u>S. E.</u>	4 Section 6							
	Gila Salt River Base and Meridian, Arizona.									
	The locality of this claim with reference to some natural object or per	manent monument a	nd additional information							
	(if any) concerning its locality are as follows: Claum is N	Woh S.F	- Section							
	(if any) concerning its locality are as follows: <u>Claim is N</u> <u>Corner of Section 6 - parallel with</u> <u>S.E.</u> to N.W.	Jeep trai	I running							
	DATED AND POSTED on the ground this <u>20</u> day of <u>p</u> LOCATOR (s) <u>Dean S. Bush and Tom Richard</u>	<u>ine</u> , 20 <u>14</u>								
	LOCATOR (S) Wlan G. Bush and lom Hichard	Lon								
	t		Form MCF100							

Revised July 2005

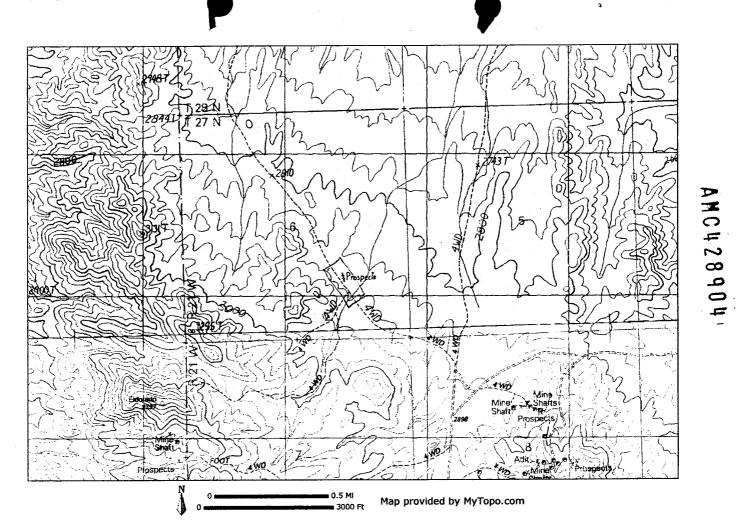
AMC428904

This form is available from the Arizona Department of Mines & Mineral Resources and may be reproduced.

.



This form is available from the Arizona Department of Mines & Mineral Resources and may be reproduced.



### Input Parameters for Geographic Report with Land

System Id = CR

Admin State = AZ

Geo State =

**Casetype Begins With** 

### Case Disp Txt = AUTHORIZED, CANCELLED, EXPIRED, PENDING, REJECTED, RELINQUISHED, WITHDRAWN

Mer Twp Rng =

Section =

Mtrs = 14 0270N 0210W 006, 14 0270N 0210W 999

Commodity =

Commodity Txt =

Pending Org =

Pend Org Decode =

Total Rows Returned: 0

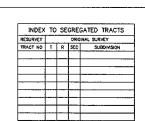
NO WARRANTY IS MADE BY BLM FOR USE OF THE DATA FOR PURPOSES NOT INTENDED BY BLM

### TOWNSHIP 27 NORTH RANGE 21 WEST OF THE GILA AND SALT RIVER MERIDIAN, ARIZONA

MOHAVE COUNTY

4 3729 3 4028 2 4049 1 4070 4 4074 3 4061 2 4048 1 4035 4 4034 3 4045 2 4056 1 4067 4 4068 3 4059

### STATUS OF PUBLIC DOMAIN LAND AND MINERAL TITLES



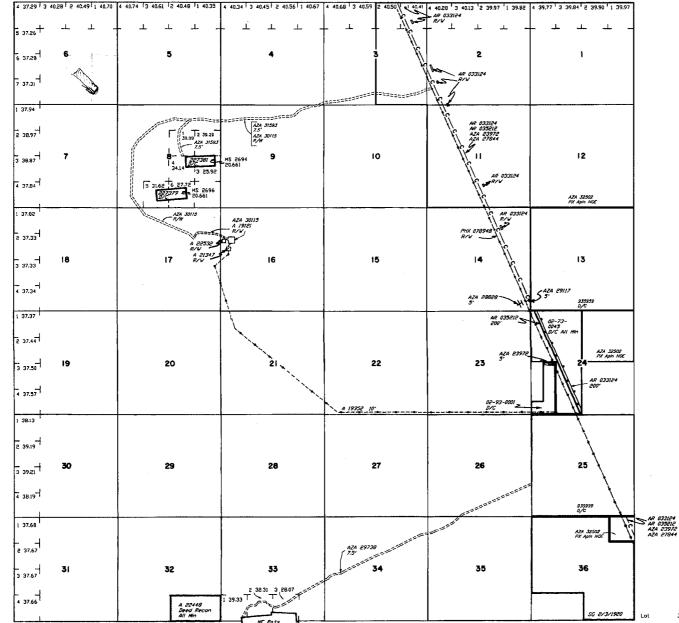


 	-		
 ··· ·			
		•	
 			 · · · ·



Long

GSR Mer CURRENT TO GS T <u>27 N</u> 3-31-2004 21 W



SCALE in chains 10 5 0 10 20 30

The second of Title, and should display of the toenship survey date of railect title charges which may i This plat only as onds has affected Refer to

635 Alasgow At. Henderson nevada 890 RECEIVED BLM AZ STATE OFFICE 2014 SEP - 2 P 3: 25 PHOENIX. ARIZONA

Dean J. Bush

LAS VEGAS NY 690



28 ALIG 2014 PN 3 L

Bureau of Land management arizona State office 1 rorth Central avenue Suite 800 phoenix, arizona 85004 attn. Claim maintenance 7ee

85004442700

Dean S. Bush 635 Hasgow st. Henderson, Nevada 89015

LAS VEGAS HV 2930



08 ALIG 2014 PM 2 L

### RECEIVED BLM AZ STATE OFFICE

2014 AUG 11 P 2:30

PHOENIX, ARIZONA

BLM arizona one north central ave. Suite 800 Phoenix, ariz. 85004-4427

85004442700